DriveBC

BC's Traveller Information System

Presented by: Samantha Eburne & Catherine Chernoff BC Ministry of Transportation and Infrastructure

June 4, 2014





DriveBC

Over 400 Web Cam Views

#1 - BC Gov't most popular website

25,000 Twitter Followers

14 Million visitors in 2013 Peak Month of 2.9 Million visitors

Accessible 24/7 desktop, mobile & phone

Real time traveller info since 2005





DriveBC – Accessibility

BRITISH

COLUMBIA





DriveBC - Features

- Road Conditions
- Incidents & Planned Events
- Weather
- Border Crossing
- Plan Your Route
- Email & Twitter Subscriptions
- Inland Ferry
- Report A Highway Problem
- Seasonal Traveller Information
- Metro Vancouver Traffic Flow



Plan Your Route







Height Restriction Tool

The Height Restriction Tool displays clearance restriction for given vehicle dimensions and destination provided by users.

 Utilizing Google Map functionality, this feature also provides users with turn-by-turn directions and is readily available on DriveBC.

 This tool is geared towards drivers operating oversized vehicles requiring a permit to travel.










BRITISH

Ministry of Transportation and Infrastructure

Open511

The vision:

A multi-jurisdictional, multi modal Traveler Information System









Open511

The benefits

- Cross jurisdictions communication: share data between cities, regions, provinces and private contractors;
- Public safety: make road status available to local and national public safety bodies (fire department, police, disaster support)
- Traveler information: allow commuters and road professional to improve their planning





How do we get there?

Open data- a commitment to share

Standards for sharing



Ministry of Transportation and Infrastructure Barryson Faits





Open North

 A Canadian Non-profit organisation that received a grant from GeoConnections to develop the standard

GeoConnections

 is a Federal Government designed to facilitate access to and use of geospatial information in Canada





Current Scope

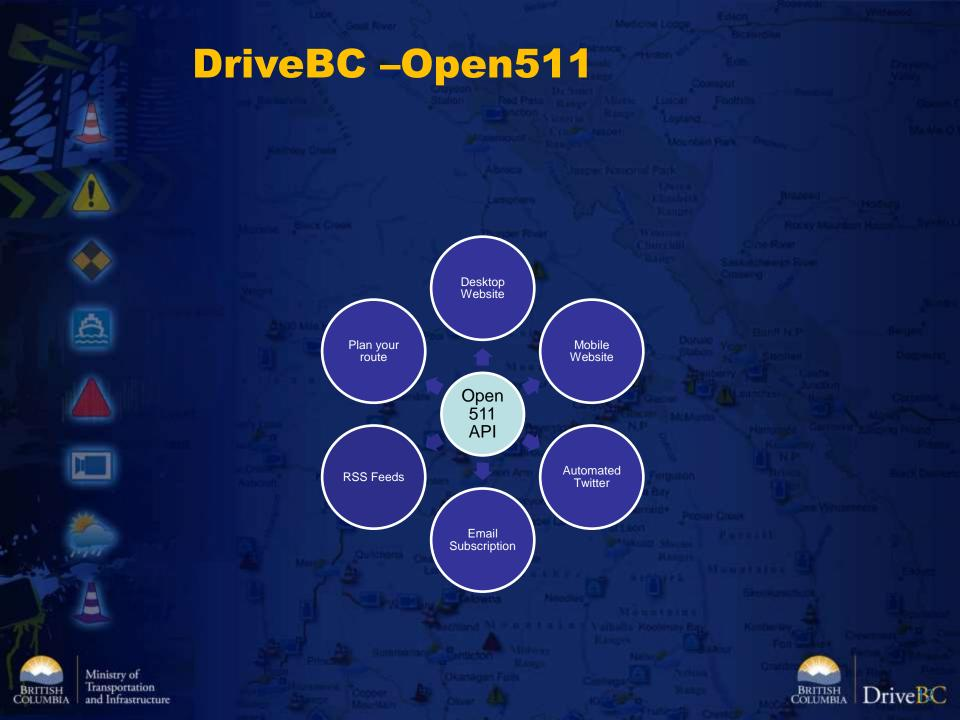
- Road event data (accident, construction, special events & weather/road conditions)
- Draft
 - Traffic cameras

Collaborators include:

Ministry of Transportation and Infrastructure of British Columbia, the City of Ottawa, the City of Montréal, the Metropolitan Transportation Commission of San Francisco Bay Area









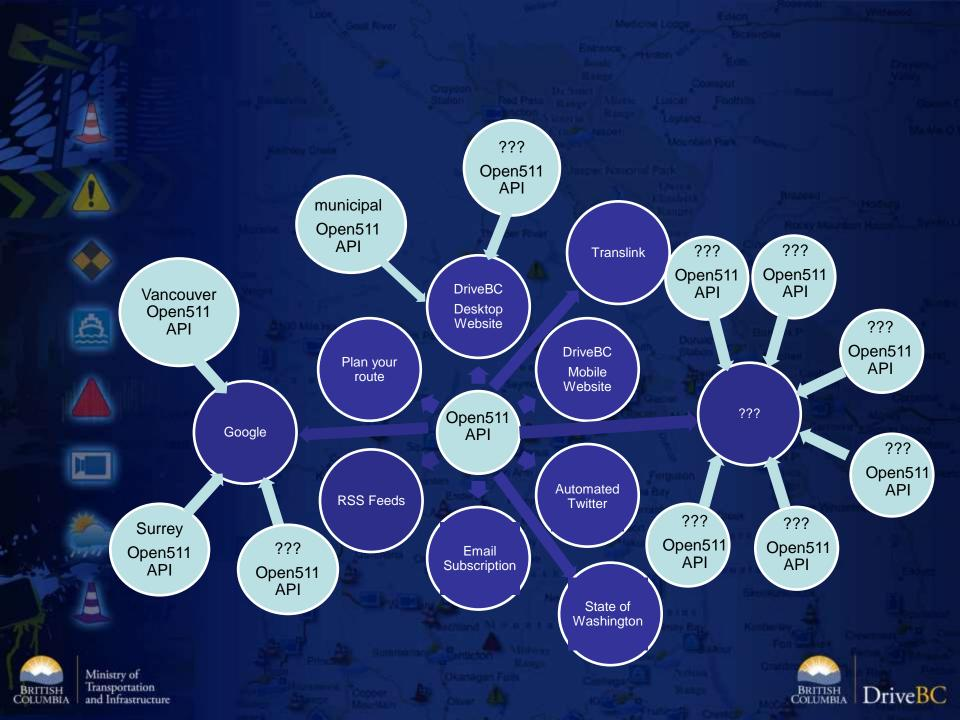
Our stakeholders have embraced open data

We have a standard for sharing open data (open511 api)

What is next ???







Thank you!

Samantha Eburne DriveBC Business Lead Ministry of Transportation and Infrastructure

Samantha.Eburne@gov.bc.ca

Catherine Chernoff Senior Technical Analyst, Information Management Branch Ministry of Transportation and Infrastructure <u>Catherine.Chernoff@gov.bc.ca</u>



